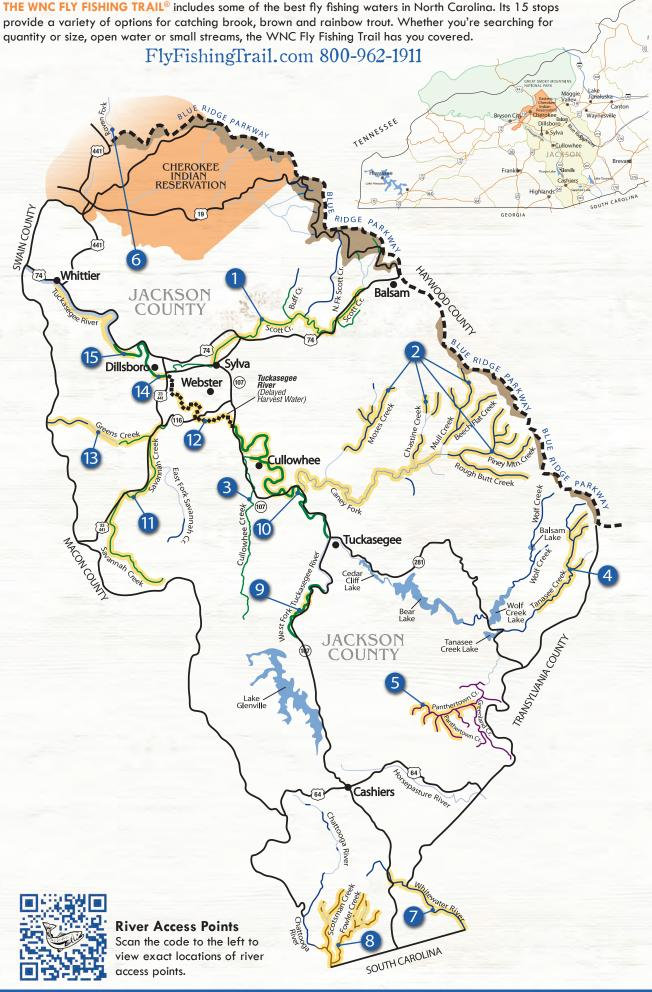
WESTERN NORTH CAROLINA Fly Fishing Trail®



SCOTT CREEK

Parking and access available via several pull-off areas along U.S. 19/23

SMALL STREAMS

Moses Creek, Mull Creek, Rough Butt Creek, Chastine Creek, Piney Mtn.Creek

Access via Moses Creek Road (SR 1740) and Caney Fork Road (SR 1737); avoid posted land

CULLOWHEE CREEK

Access via Jackson County Recreation Center (Cullowhee) and Western Carolina University

TANASEE CREEK

Parking and access available at bridge on Tanasee Creek Road (SR 1762)

PANTHERTOWN CREEK

Parking and access at end of Breedlove Road (SR 1121), with two-mile walk down to stream

RAVEN FORK (Cherokee Trophy Water) Parking and access via several pull-off areas along Big Cove Road

WHITEWATER RIVER

Parking and access along N.C. 107, a few miles south of Cashiers

SCOTSMAN AND FOWLER CREEKS INTO THE CHATTOOGA RIVER

Access available via Whitesides Cove Road (SR 1107) or Bullpen Road (SR 1100) in Nantahala National Forest

WEST FORK TUCKASEGEE RIVER

Parking and access available on N.C. 107 near the Thorpe Power House

TUCKASEGEE RIVER (East Laporte Park to NC 107 Bridge)

> Parking and access available at East LaPorte Park and pull-off areas along Old Cullowhee Road

SAVANNAH CREEK Parking and access available via several pull-off

areas along U.S. 23/441 **TUCKASEGEE RIVER**

(NC 107 Bridge to Dillsboro park) Parking and access available via numerous pull-off areas along North River Road

GREENS CREEK

Parking and access available via pull-off areas along Greens Creek Road (SR 1370)

TUCKASEGEE RIVER IN DILLSBORO Parking and access available at Dillsboro park and Best Western River Escape Inn

LOWER TUCKASEGEE RIVER (Barker's Creek Bridge to Whittier)

> Parking and access available via pull-offs and businesses along 10-mile stretch of U.S. 19

TROUT STREAM REGULATIONS



Hatchery Supported Water



Wild Trout Water





Delayed Harvest Water





Wild Trout with Natural Bait





GUIDES

- 1. AB'S FLY FISHING GUIDE SERVICE (Sylva) Fly fishing guide services. 828-226-3833 • http://www.abfish.org/
- 2. BLUE CHIP FLY FISHING (Whittier) Guided Fishing Trips. 954-263-4452 • http://bluechipflyfishing.com/
- 3. BROOKINGS ANGLERS (Cashiers) Guided fishing trips, equipment and cabin rentals. 828-743-3768 http://www.brookingsonline.com/
- 4. CAROLINA TROUT GUIDES (Sylva) No experience or gear is necessary as they'll will furnish everything you need to catch trout. 828-507-0425
- https://www.carolinatroutguides.com/
- 5. DREAM CATCHER'S FISHING (Sylva) Fly fishing equipment and guide services. 828-354-0250 http://www.dreamcatcherguides.com/
- 6. FONTANA GUIDES (Sylva) Guided fishing trips. 828-736-2318 • http://fontanaguides.com/
- 7. LET'S TIE ONE ON FLY FISHING (Cashiers) Wade trips and lessons, any skill level. 828-200-4089 http://letstieoneonflyfishing.net
- 8. RIVERS EDGE OUTFITTERS (Cherokee) Located in Cherokee near the GSMNP. (828) 497-9300 http://www.wncfishing.com 9. TUCKASEEGEE FLY SHOP (Sylva) Guided trips & fly fishing

equipment. 828-488-3333 • https://www.tuckflyshop.com/ List of Jackson County Fly Fishing guides current as of printing.

For the most up-to-date list visit FlyFishingTrail.com

First time on the water? Not a problem. We have plenty of great guides to help you have a fun, memorable experience. Whether it's your first time or looking to improve your skills, they'll take care of you. Book today: www.FlyFishingTrail.com





SCOTT CREEK

The Stretch: Roughly 10 miles from headwaters near Balsam down to Sylva

Access Point(s): Parking and access available via several pull-off areas along U.S. 19/23

Type of Water: Hatchery supported Available Fish: Brown, rainbow **Numbers or Size:** Numbers

Noteworthy: Stretch also includes North Fork Scott Creek and Buff Creek, which are very scenic

SMALL STREAMS Moses Creek, Mull Creek, Rough Butt Creek, Chastine Creek, Piney Mtn. Creek

The Stretch: Collection of small streams in eastern Jackson County, below Blue Ridge Parkway Access Point(s): Via Moses Creek Rd (SR 1740) and Caney Fork Rd (SR 1737), avoid posted land

Type of Water: Wild trout Available Fish: Brook, rainbow Numbers or Size: Numbers

Noteworthy: Mountainous terrain, includes several large

waterfalls

CULLOWHEE CREEK

The Stretch: From Tilley Creek to the confluence of the Tuckaseegee

Access Point(s): Access via Jackson County Recreation Center (Cullowhee) and Western Carolina University. Park at Picnic Area at WCU.

Type of Water: Hatchery-Supported

Available Fish: Rainbow, brown, occasional brook **Numbers or Size:** Numbers

Noteworthy: WCU is one of a handful of colleges in the

country with a trout stream through campus

TANASEE CREEK

The Stretch: Roughly 2-3 miles from Tanasee Creek bridge up to headwaters

Access Point(s): Parking and access available at bridge on Tanasee Creek Road (SR 1762) Type of Water: Wild trout

Available Fish: Brown **Numbers or Size: Both**

Noteworthy: Very scenic stretch in the Nantahala

National Forest

PANTHERTOWN CREEK

The Stretch: Entire stream, roughly 3 miles Access Point(s): Parking and access at end of Breedlove Rd. (SR 1121), with 2-mile walk to creek Type of Water: Catch & Release Single Hook Artificial Lure Available Fish: Brook

Numbers or Size: Numbers

Noteworthy: Located in Panthertown Valley, which is known as the "Yosemite of the East" because of its bowl shape and rocky bluffs

RAVEN FORK (Cherokee Trophy Water)

The Stretch: Starts at Blue Ridge Parkway bridge and goes north for 2.2 miles

Access Point(s): Parking and access via several pull-off areas along Big Cove Road; foot paths run along the stream Type of Water: Catch & release fly fishing only Available Fish: Golden, rainbow, brown, brook and Donaldson trout

Numbers or Size: Both

Noteworthy: This stretch is also called Cherokee Trophy Water and fish of 20-30 inches are common; Cherokee annual permit and daily permit required

WHITEWATER RIVER

The Stretch: Roughly 2-3 miles from Hwy. 107 down to the South Carolina state line

Access Point(s): Parking and access along N.C. 107, a few miles south of Cashiers

Type of Water: Wild trout

Available Fish: Brook, brown and rainbow

Numbers or Size: Numbers

Noteworthy: Flows into Whitewater Falls, the highest waterfall east of the Mississippi

SCOTSMAN AND FOWLER CREEKS INTO THE CHATTOOGA RIVER

The Stretch: Roughly 2-3 miles of each stream flowing down into the Chattooga River

Access Point(s): Access available via Whiteside Cove Rd (SR 1107) or Bullpen Rd (SR 1100) in Nantahala National Forest

Type of Water: Wild trout with natural bait Available Fish: Brown, rainbow

Numbers or Size: Numbers (creeks), size (Chattooga) Noteworthy: The movie "Deliverance" was filmed on the Chattooga River

WEST FORK TUCKASEGEE RIVER

The Stretch: From small reservoir at Thorpe Power House upstream several hundred yards Access Point(s): Parking and access available along

N.C. 107 near Thorpe Power House Type of Water: Hatchery supported Available Fish: Brown, rainbow

Numbers or Size: Numbers Noteworthy: Although hatchery supported, this has nice concentration of stream-raised fish

TUCKASEGEE RIVER

The Stretch: Roughly 2-3 miles from park to bridge Access Point(s): Parking and access available at East Laporte Park and pull-off areas along Old Cullowhee

Type of Water: Hatchery supported Available Fish: Rainbow, brook and brown

Numbers or Size: Numbers

Noteworthy: East Laporte Park has picnic tables and public restrooms

SAVANNAH CREEK

The Stretch: About 10 miles from headwaters in Pumpkintown into Tuckasegee River Access Point(s): Parking and access available via several pull-offs along U.S. 23/441 Type of Water: Hatchery supported Available Fish: Rainbow, brown **Numbers or Size:** Numbers Noteworthy: Access limited the closer you get to the Tuckasegee River

TUCKASEGEE RIVER (NC 107 Bridge to Dillsboro park)

The Stretch: Roughly 4- to 5-mile stretch from bridge to park

Access Point(s): Parking and access available via numerous pull-offs along North River Road Type of Water: Delayed harvest

Available Fish: Brook, brown and rainbow Numbers or Size: Both

Noteworthy: Best place to achieve the Tuckasegee

Slam (catch all three species in one spot)

GREENS CREEK

The Stretch: About 3-4 miles from Macon County line to Savannah Creek

Access Point(s): Various places along Greens Creek Road (SR 1370), avoid posted land Type of Water: Wild trout, undesignated,

hatchery supported Available Fish: Rainbow, some brown

Numbers or Size: Numbers

Noteworthy: Portion of the creek flows through the Nantahala National Forest

TUCKASEGEE RIVER (in Dillsboro)

The Stretch: About 1 mile from Dillsboro park through town Access Point(s): Various places between park and Best Western River Escape Inn

Type of Water: Hatchery supported Available Fish: Rainbow, brown

Numbers or Size: Size

Noteworthy: Includes two lodging options, Best Western River Escape Inn and Dillsboro Inn

LOWER TUCKASEGEE RIVER (Barker's Creek Bridge to Whittier)

The Stretch: Roughly 8-10 miles from bridge to Whittier Access Point(s): Parking and access via pull-offs and businesses along U.S. 19 freeway

Type of Water: Hatchery supported, undesignated Available Fish: Rainbow, brown

Numbers or Size: Size

Noteworthy: The stretch is also home to

smallmouth bass

STEWARDSHIP OF OUR WATERS











WE LOVE OUR WATERS WE LOVE TO SHARE THEM WITH YOU. PLEASE REMEMBER TO ALWAYS LEAVE NO TRACE® ON YOUR NEXT FISHING TRIP.

Everyone using the WNC Fly Fishing Trail is asked to make the following pledge:

"As a true sportsman, I pledge to never litter and to avoid trespassing on private lands. I will respect the rights of property owners, and always leave the streams in better condition than I found them."

MOUNTAIN HERITAGE TROUT WATERS

Jackson County, North Carolina has the longest contiguous stretch of waters that have been designated by the NC Fish & Wildlife Department as NC Mountain Heritage Trout Waters, comprising of three cities of the thirteen in the state, with numerous unnamed waters also comprising the richest, most diverse, productive trout fisheries in North Carolina. Learn more about their \$5, 3-day fishing license, up-to-date regulations and details about Mountain Heritage Trout Water locations at www.ncwildlife.org.

RESTROOMS

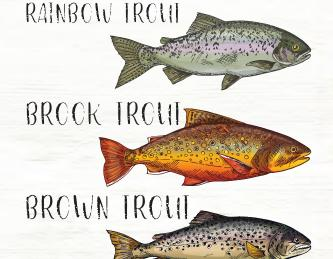
Only the fish should go in the river. Please respect the landowners who live along the river corridors and don't use the river as a restroom. There are fifteen public restrooms for use around the Fly Fishing Trail. Scan the code on the right.



Photos Courtesy Brookings Angler


TROUT SPECIES

Have you heard of the Tuck Grand Slam? For a "reel" good time on the water, catch a Rainbow, Brook, and Brown Trout to land a Tuck Grand Slam!





For a complete list of guide services and accommodations, visit Discover Jackson NC.com or call 1-800-962-1911.



A Guide to 15 Prime Fishing Stops in North Carolina's Trout Capital®